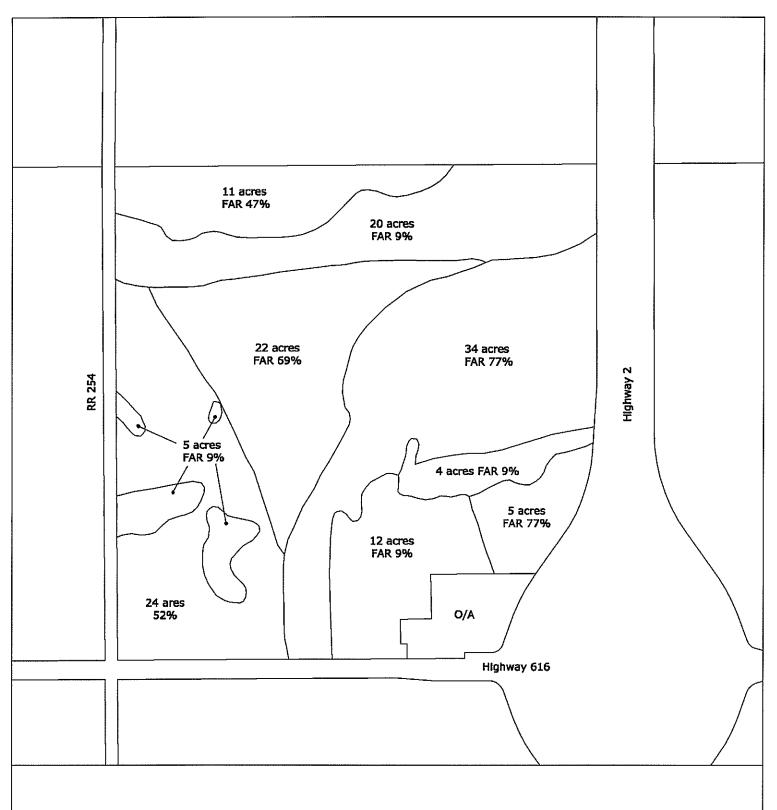


Viewland Industrial Park Area Structure Plan SW 33-47-25-4 Map 2 Recent Air Photograph

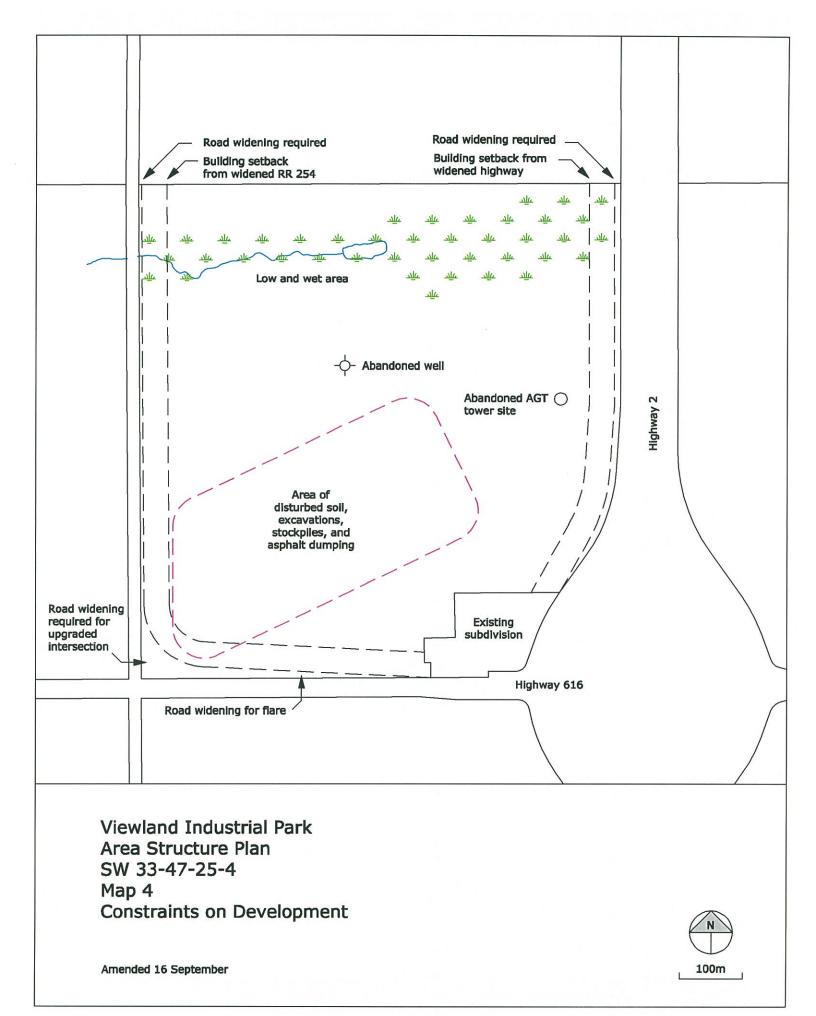


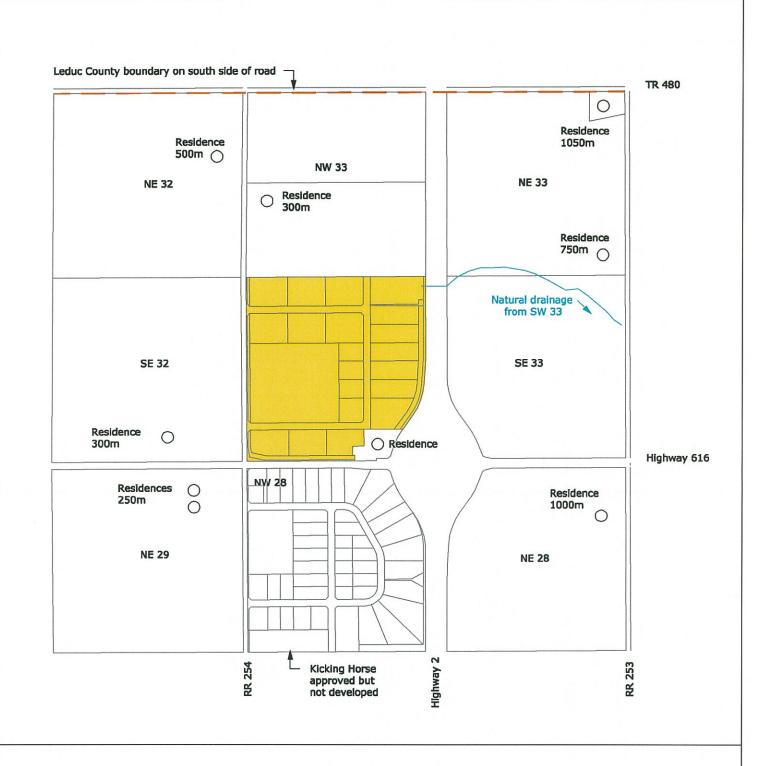


Viewland Industrial Park Area Structure Plan SW 33-47-25-4 Map 3 Farmland Assessment Ratings

Soll zone boundaries by McAlpine 1984 Assessment dated 2013



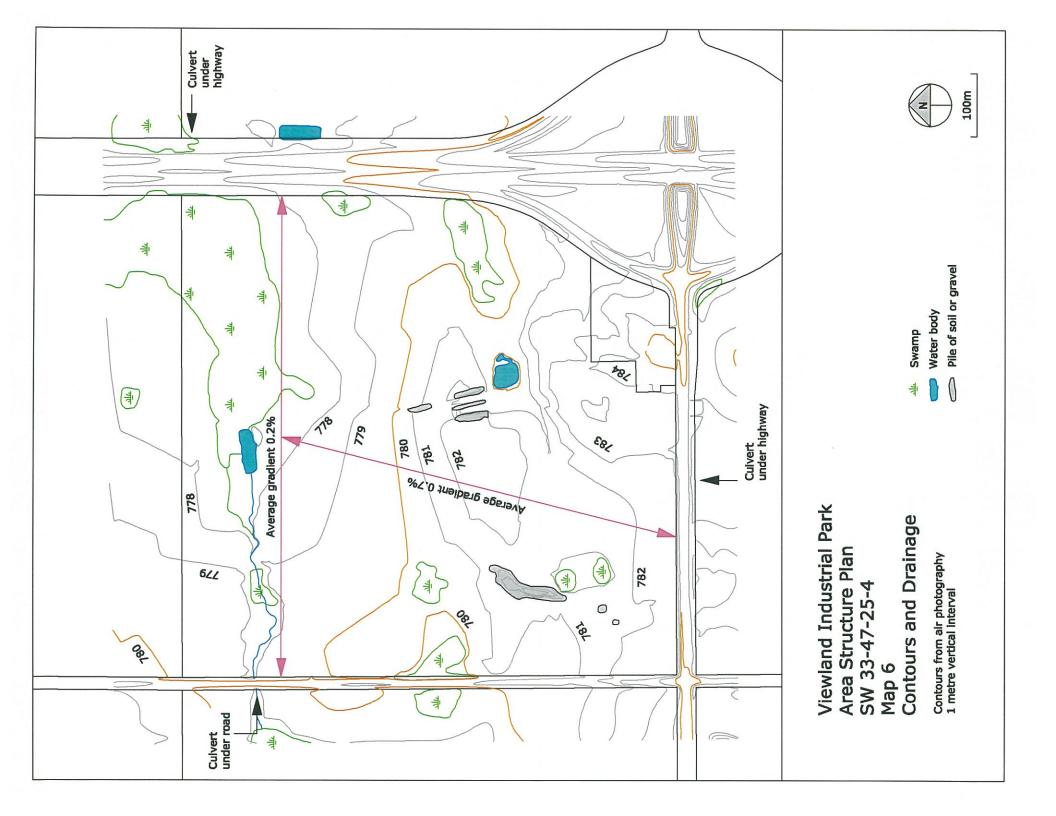


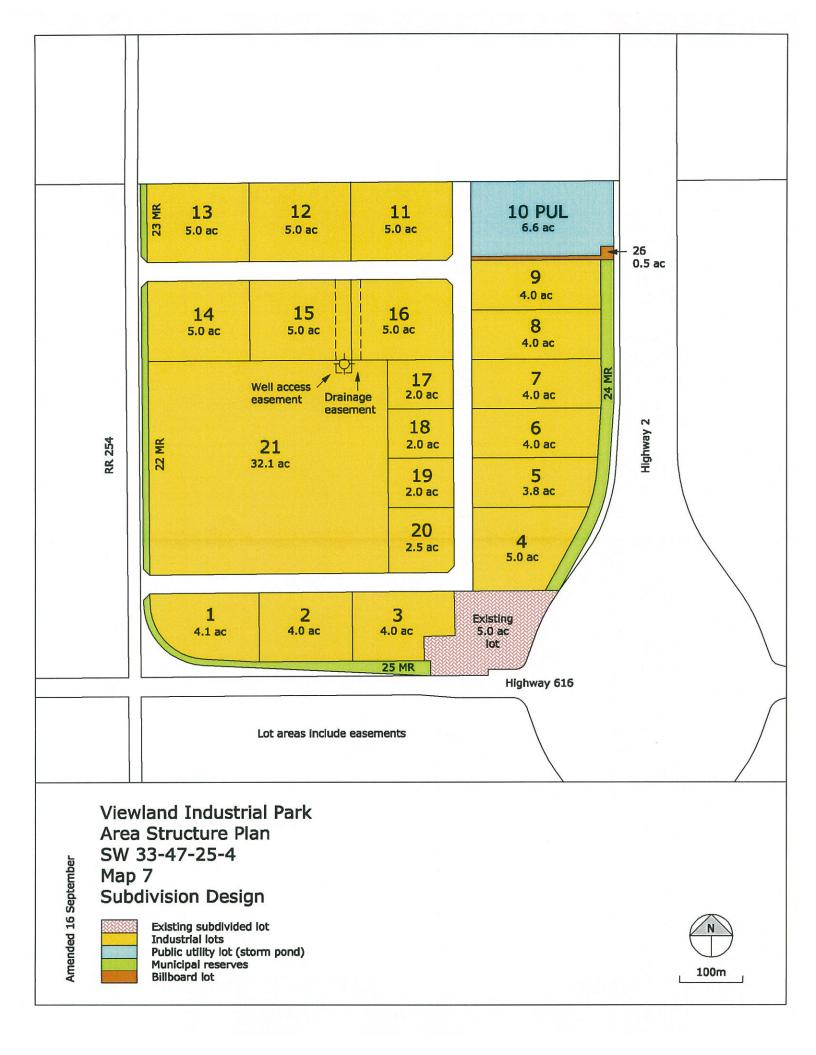


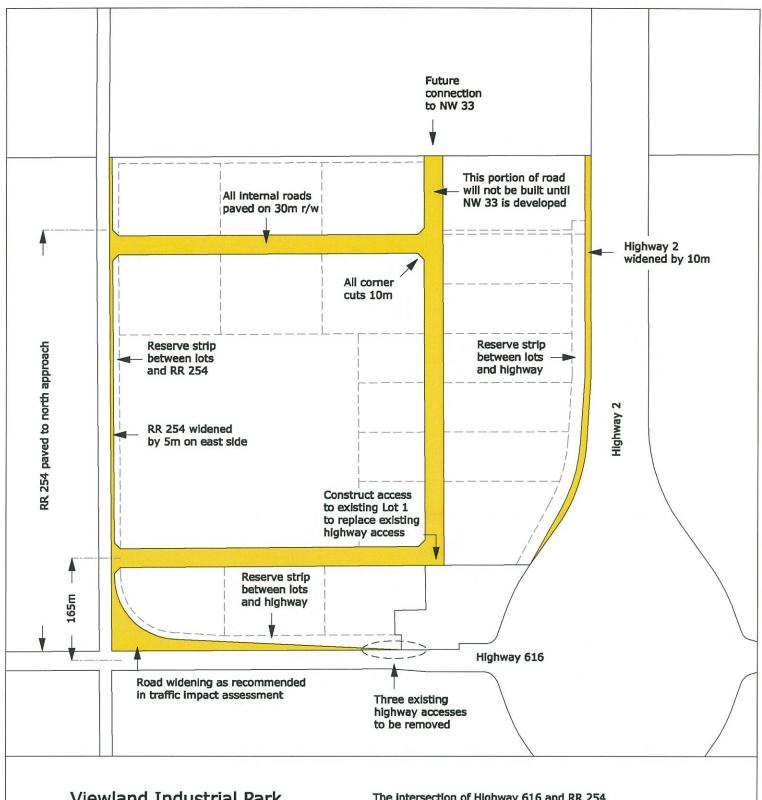
Viiewland Industrial Park Area Structure Plan SW 33-47-25-4 Map 5 Neighbouring Lands



200m





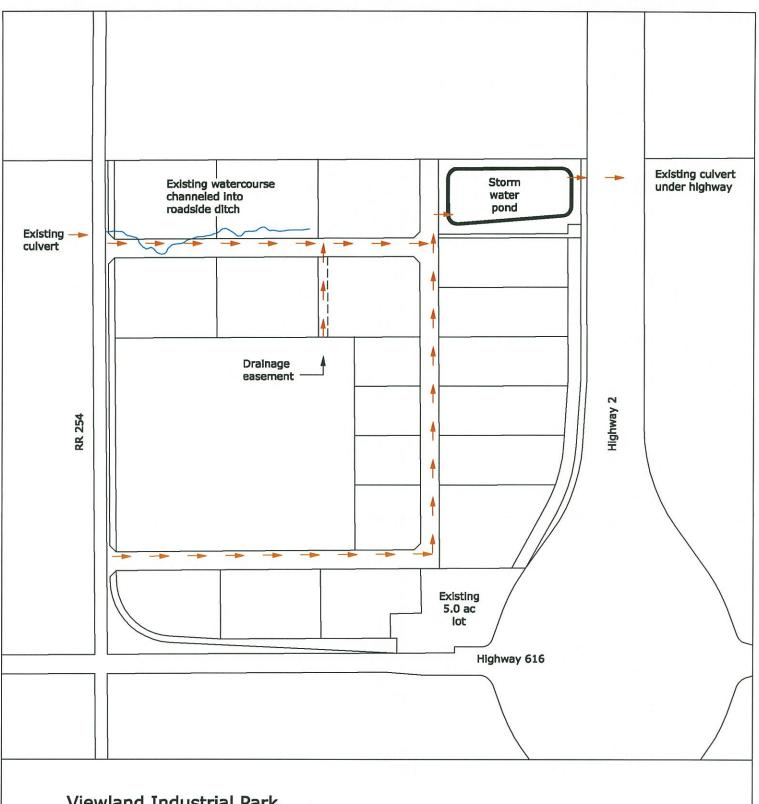


Viewland Industrial Park Area Structure Plan SW 33-47-25-4 Map 8 Road System

The intersection of Highway 616 and RR 254 and the cross section of Highway 616 will be upgraded by the developer as recommended by the TIA and to the satisfaction of Alberta Transportation

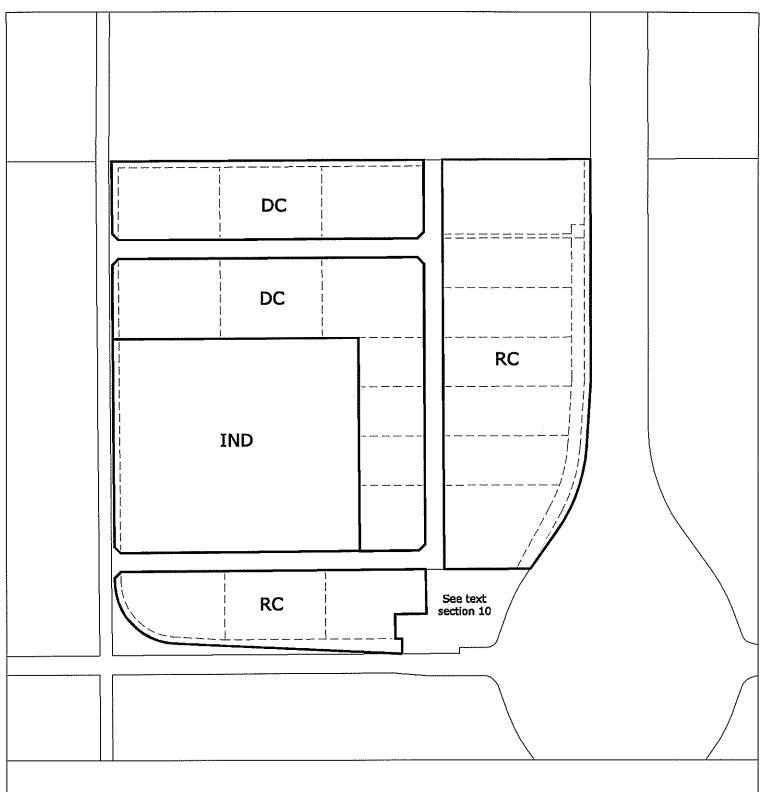


Amended 25 November 2015



Viewland Industrial Park Area Structure Plan SW 33-47-25-4 Map 9 Drainage Plan

Amended 16 September



Viewland Industrial Park Area Structure Plan SW 33-47-25-4 Map 10 Proposed Zoning

RC Rural Commercial IND Industrial DC Direct Control



100m

